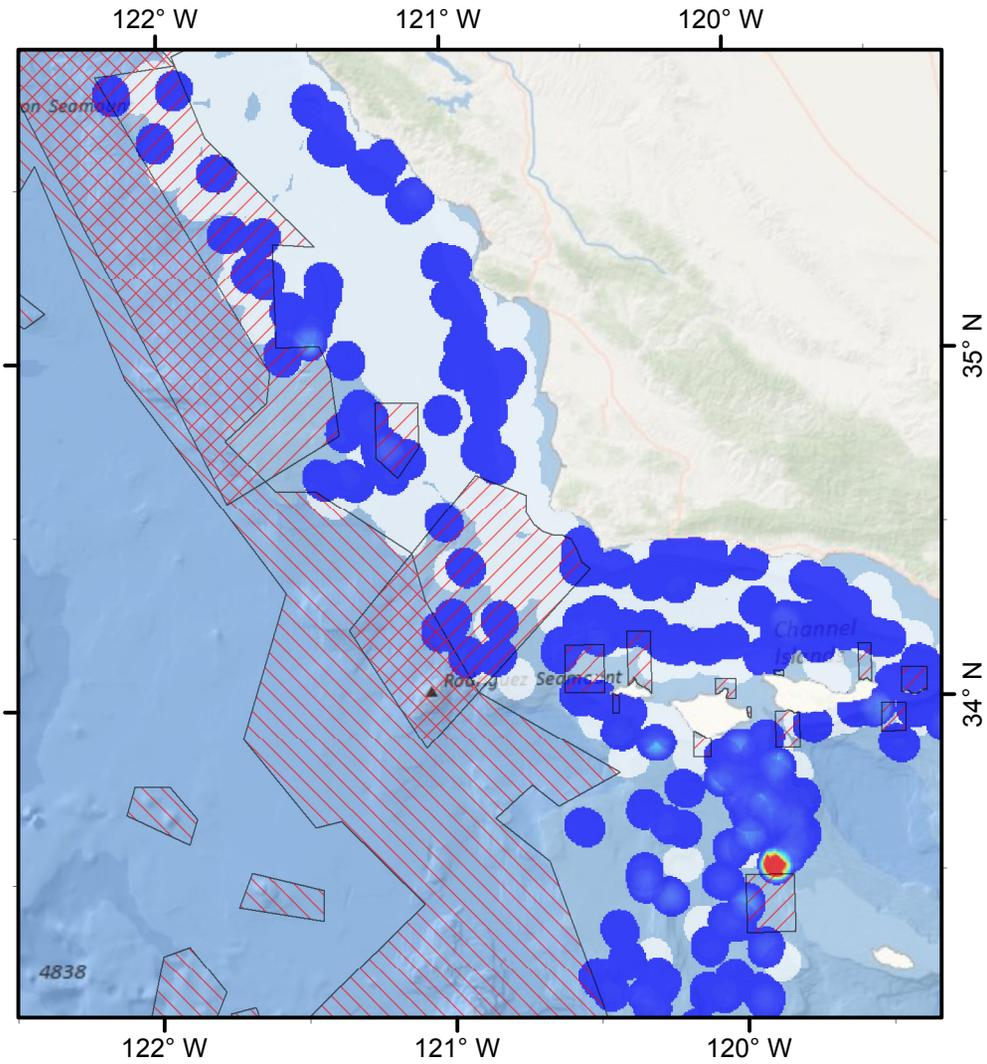
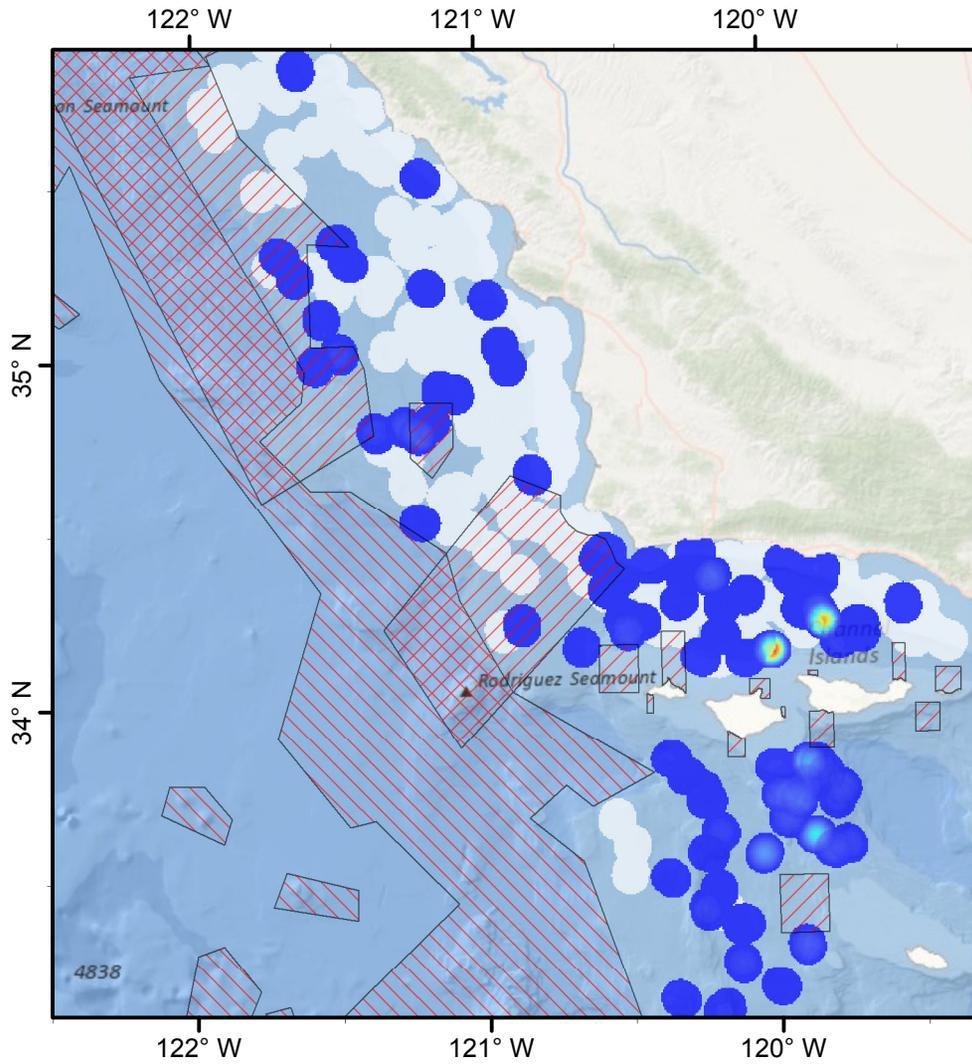


Before **Standardized Coral and Sponge Catch (WCGBTS)** After



**F3**

0 20 40 60 80 100  
Kilometers

0 20 40 60 80  
Nautical Miles

Map Scale: 1:2,400,000

Date Saved: 20 Aug 2012

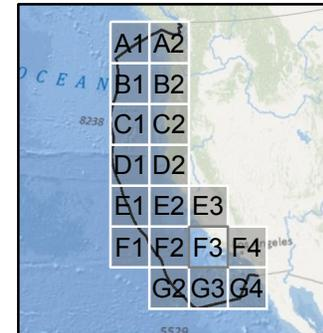
Author: Curt Whitmire (NOAA Fisheries - NWFSC)

**CPUE (kg/km)**

High : 0.441

Low : 0.002

EFH Cons. Area



Map 7 of 10

Search Radius: 6,000 m  
Cell Size: 500 m